

City Limits (DOT 2013-05)

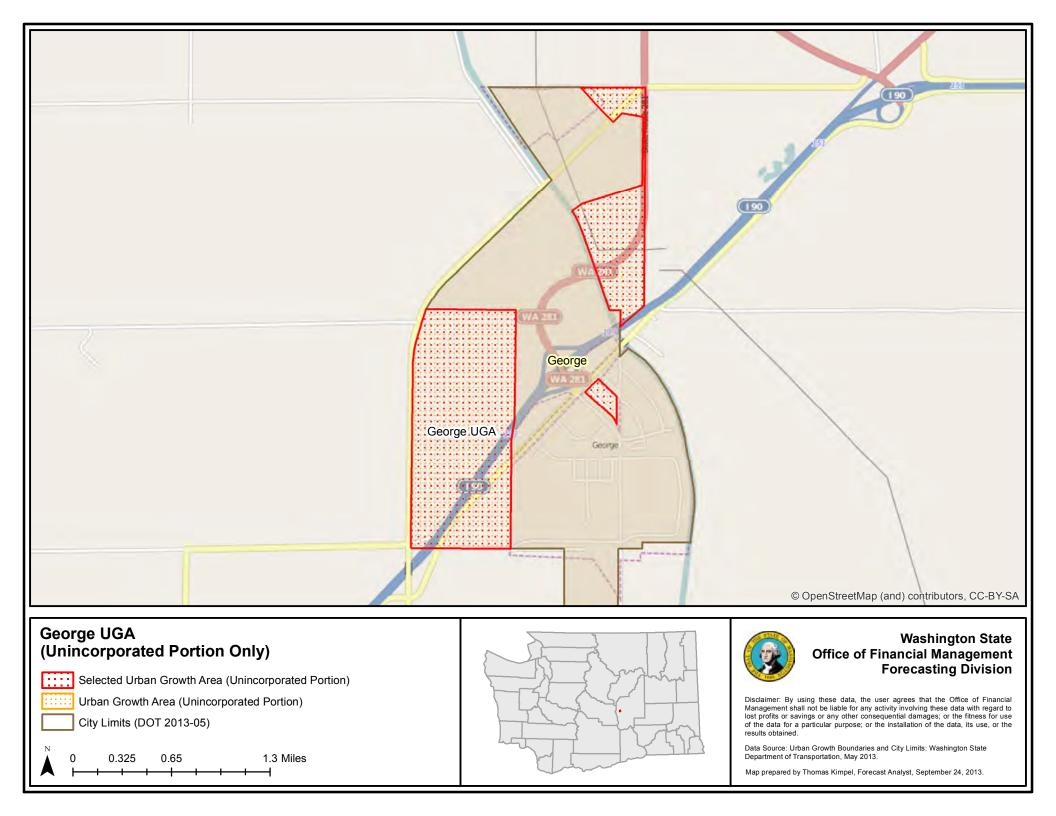
0.5

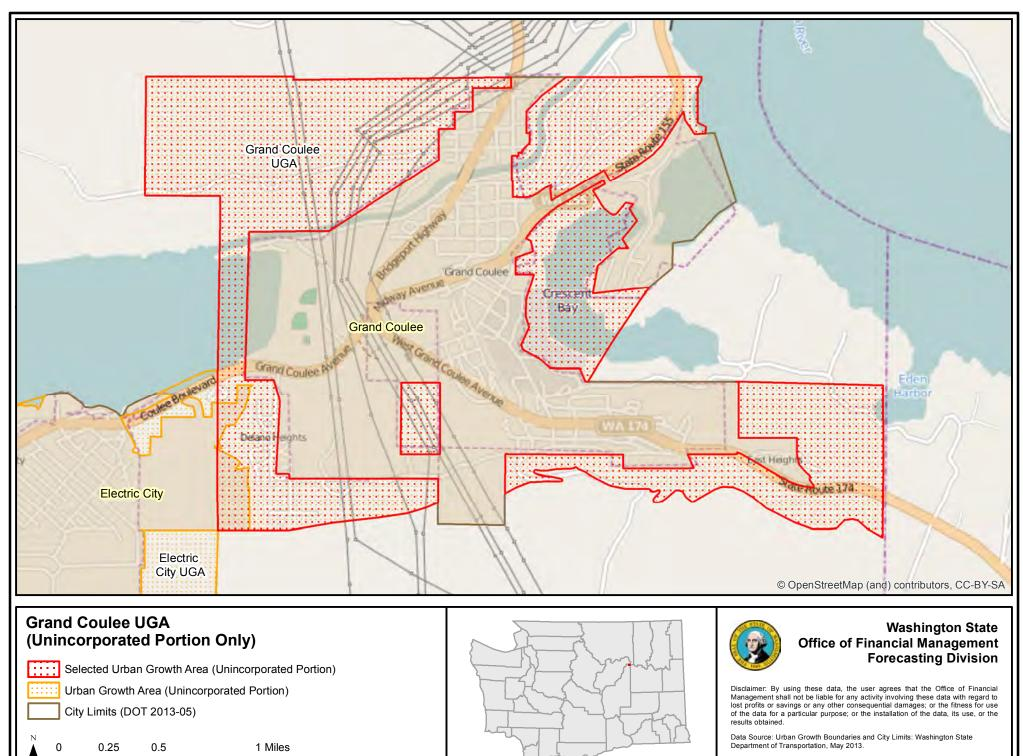
2 Miles

Disclaimer: By using these data, the user agrees that the Office of Financial Management shall not be liable for any activity involving these data with regard to lost profits or savings or any other consequential damages; or the fitness for use of the data for a particular purpose; or the installation of the data, its use, or the results obtained.

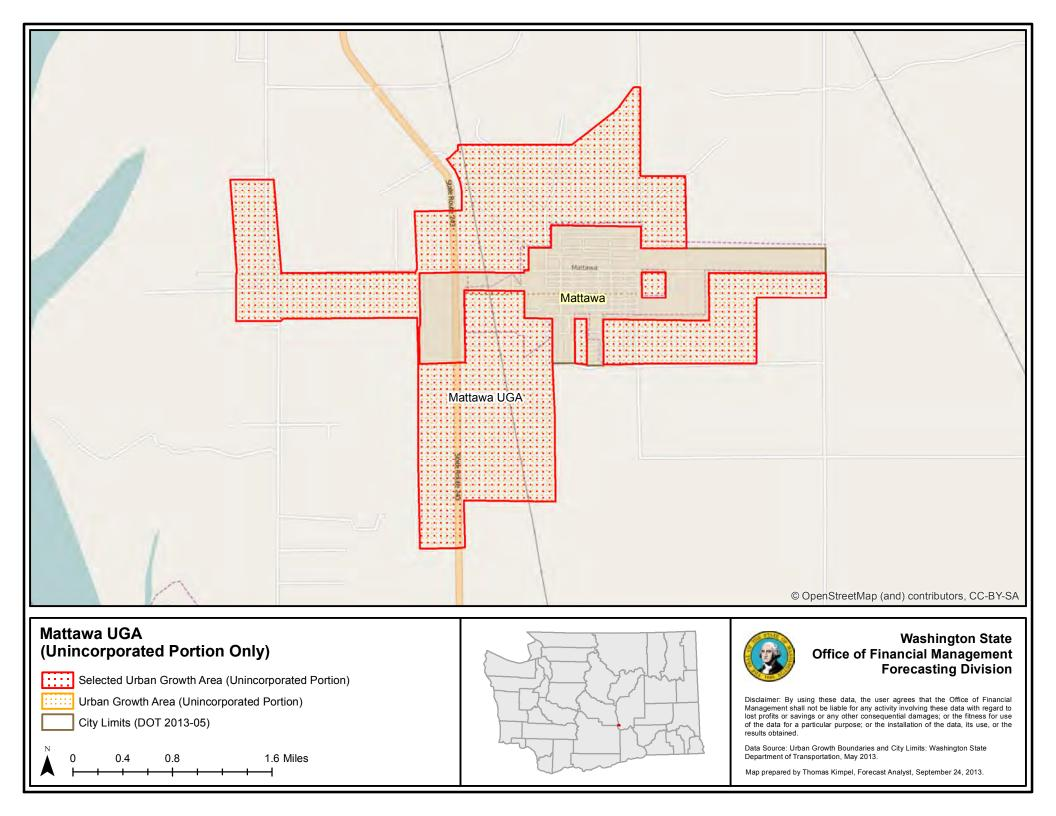
Data Source: Urban Growth Boundaries and City Limits: Washington State Department of Transportation, May 2013.

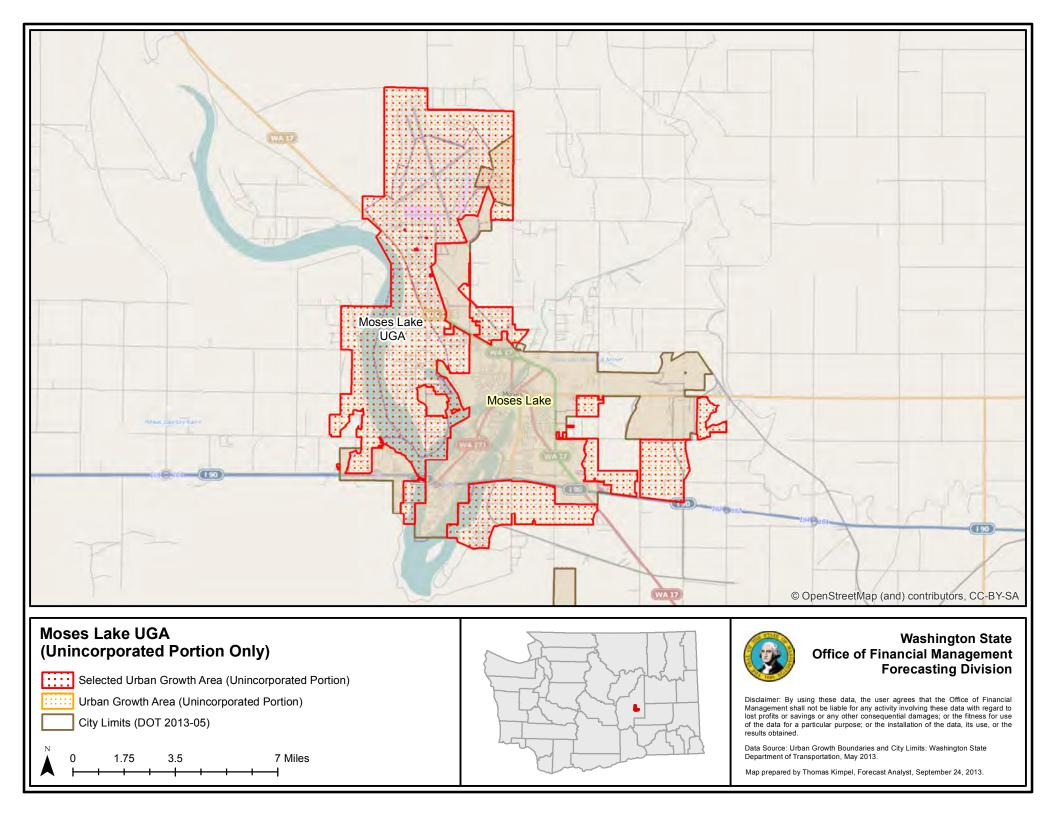
Map prepared by Thomas Kimpel, Forecast Analyst, September 24, 2013.

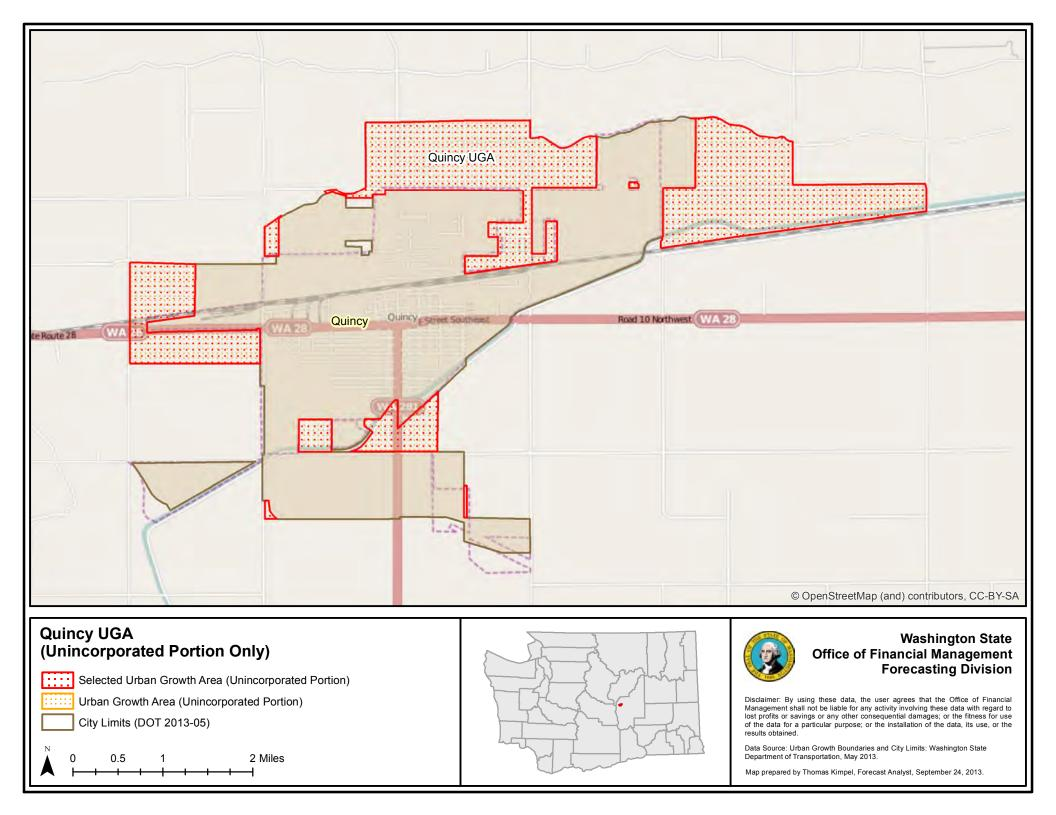


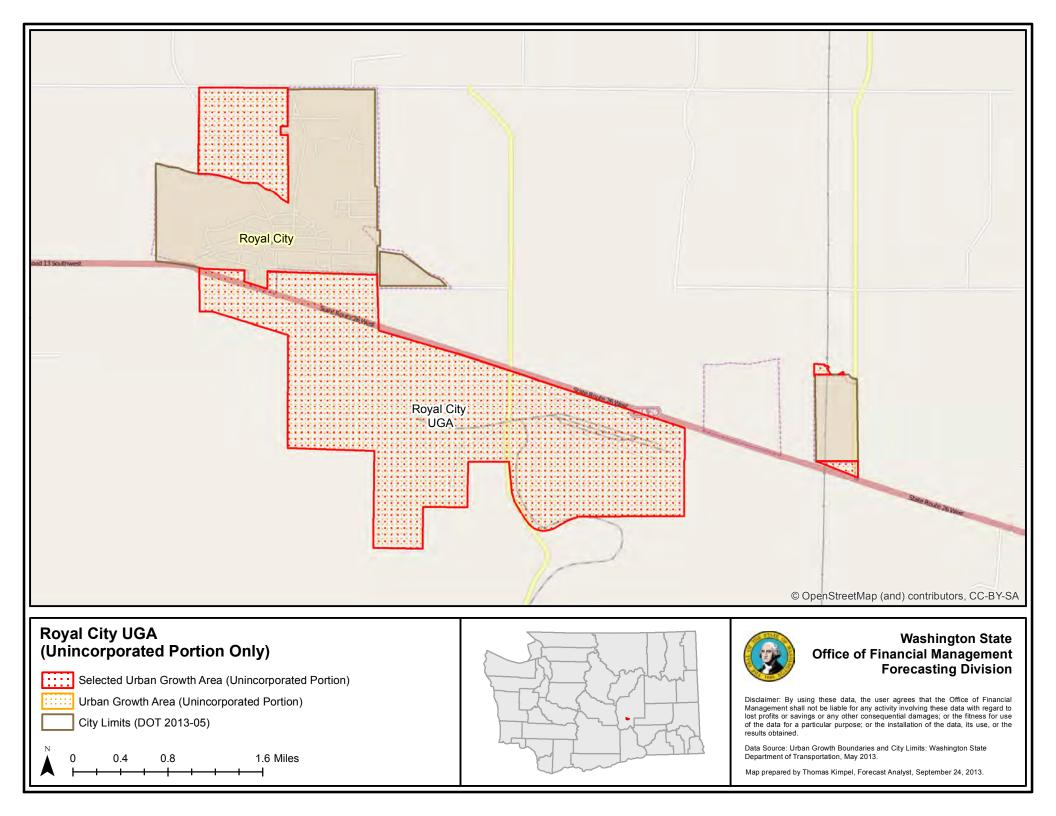


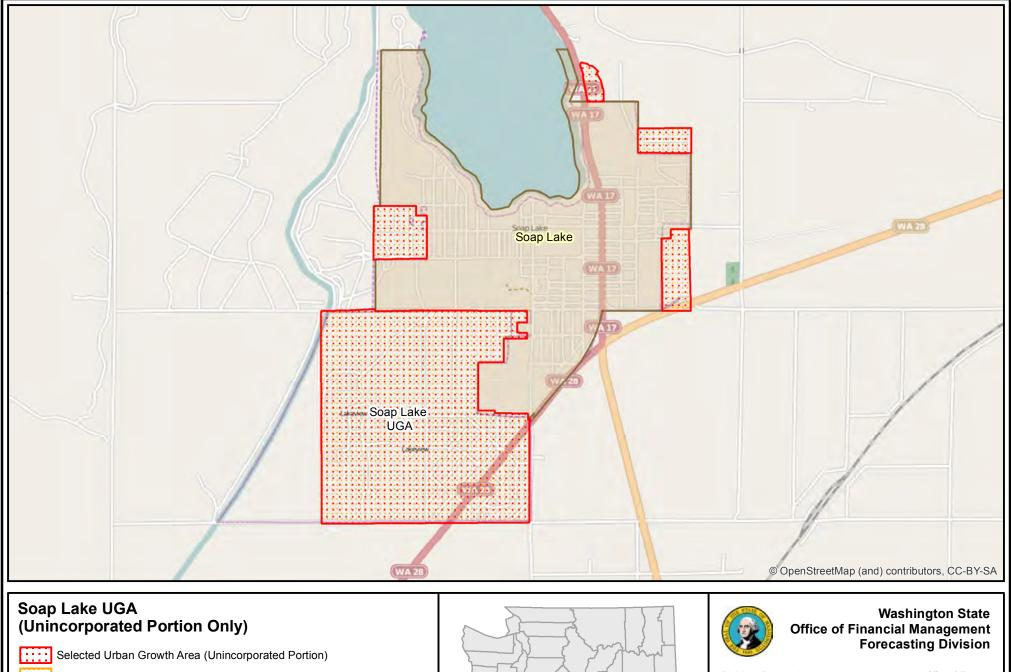
Map prepared by Thomas Kimpel, Forecast Analyst, September 24, 2013.











Urban Growth Area (Unincorporated Portion)

City Limits (DOT 2013-05)

0.35

0.7 1.4 Miles



Disclaimer: By using these data, the user agrees that the Office of Financial Management shall not be liable for any activity involving these data with regard to lost profits or savings or any other consequential damages; or the fitness for use of the data for a particular purpose; or the installation of the data, its use, or the results obtained.

Data Source: Urban Growth Boundaries and City Limits: Washington State Department of Transportation, May 2013.

Map prepared by Thomas Kimpel, Forecast Analyst, September 24, 2013.

